

Viewpoint 07 - Shreve Road - Looking Southeast toward Substation - Proposed View (2 Year Growth)

For on-screen display: Scale bar to be 4 inches (101.6 mm) wide Viewing distance 19.7 inches (50 cm)



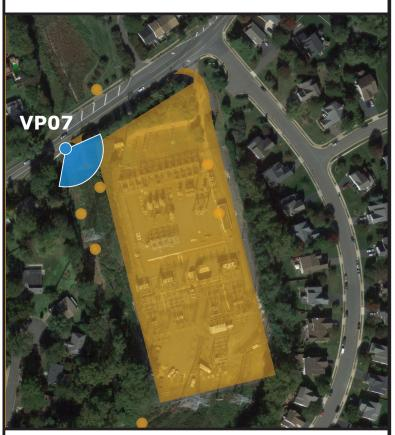
Idylwood Substation

Viewpoint 07

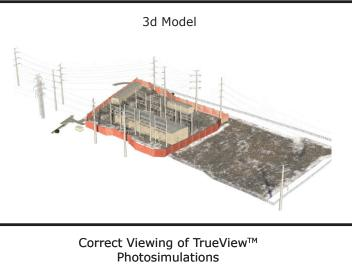
Shreve Road Looking Southeast toward Substation Falls Church, VA 22043

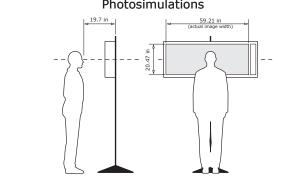
Proposed View (2 Year Growth)

Viewpoint Location Proposed Substation



Easting Position (Virginia North Zone, NAD 83):11849903.6 Northing Position (Virginia North Zone, NAD 83):7008454.5 Elevation of Viewpoint Position (NAD 88 / ft): 374.5 Height of Camera Above Ground (ft): Date of Photography: 30-Jan-2014 at 1:42 pm Orientation of View: Horizontal Field of View: Vertical Field of View:





NOTES: Viewpoint locations have been precision surveyed by

Dewberry *Gainesville, Virginia 13575 Heathcote Boulevard Suite 130 Gainesville, VA 20155 703.468.2211*

Heights are above mean sea level.

No part of this photosimulation shall be altered in any way.

Substation model subject to final engineering.

Photosimulation Created Using TrueView[™] Technology (Patent No.: US 8,184,906 B2)

Provided by



www.truescape.com